





Periodical Report 6 Months of project implementation

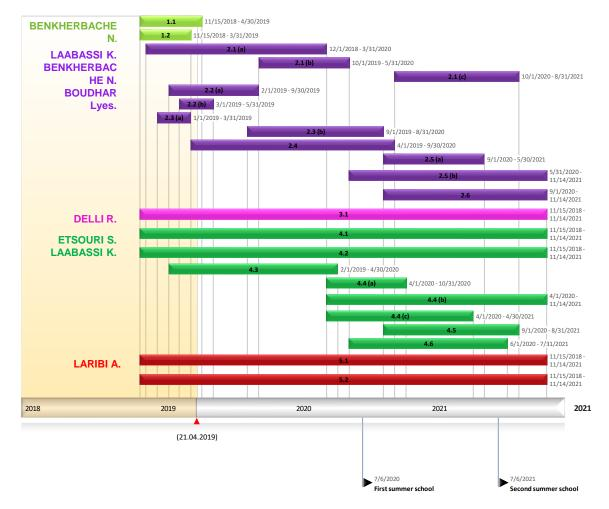
New Curricula in
Precision Agriculture
Using GIS Technologies
and Sensing Data

ECOLE NATIONALE SUPERIEURE AGRONOMIQUE (ENSA, ALGIERS) SOIL SCIENCE DEPARTMENT



Dr. Laribi Abdelkader

Work plan





Work group

N°	Titre	Responsable
WP01	Review of the current curricula for BA/MSc	Mrs. BENKHERBACHE Nadjat
WP02	Prepare a set of new core curricula	Mr. LAABASSI Karim
WP03	Strategy assurance quality / quality plan (QP)	Mr. DELLI Réda
WP04	Project dissemination and communication plan	Mr. ETSOURI Salim
WP05	Management project	Mr. LARIBI Abdelkader



Courses to update

For administrative reasons, we are studying the possibility of creating new programs in PA (Master). Among the modules that can be updated:

- Aerial Photointerpretation and Remote sensing (30 h), course taught in Agricultural Hydraulics.
- Geographic Information System (30 h), course taught in Agricultural Hydraulics.





Criteria for teacher selection for trainings

- Age till 57 years (preferable),
- Academic degree (from lecturer to Professor)
- Knowledge of English at least intermediate level
- Motivation and commitment to participate in the project
- Professional competence area coincides with subject domain at least of 1 discipline of the project
- Experience of teaching not less than 5 years





Teacher that will develop new courses

Regarding this first training the teachers who will be involved in the developement of the new courses are:

- > Mr. ETSOURI Salim
- Mr. BOUDHAR Lyes
- > Mr. LARIBI Abdelkader







Equipment & Software

The persons who will be responsible for the equipment purshase and software installation are:

- Mr. LAABASSI Karim
- > Mr. ETSOURI Salim
- Mr. LARIBI Abdelkader (Coordinator)





Dissemination plan

For more details see file on dissemination strategy

- CUPAGIS ENSA Email
- > ENSA website
- Media / Social Media
- Press releases
- Meetings schedule
- Conference / presentations

Events / workshops





Dissemination plan

ENSA plans to carry out two events by the end of 2019



1-Preparation of an open day on the CUPAGIS project at the ENSA.

2-Preparation of a workshop on the application of Geographic Information Systems (GIS) and remote sensing in agriculture (October 2019).





Non-consortium organizations







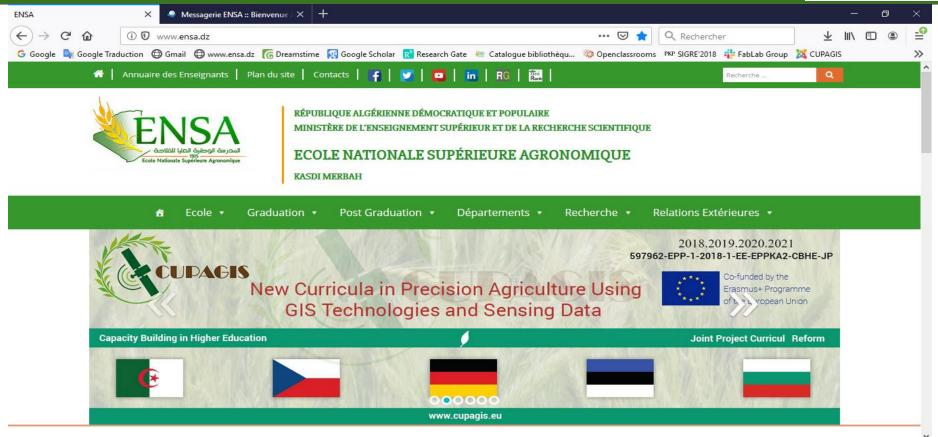
LIST OF NON ACADEMIC PARTNERS AND ORGANIZATIONS

CDER (UDES) - INCT - Service FIE - ORUS - CDTA - CRTI - ONID - ONM - CeviAgro - MADRP (INRAA, INSID, OAIC, ITGC...)













Projet ERASMUS+CUPAGIS

New Curricula in Precision Agriculture Using GIS Technologies and Sensing Data

Le projet **CUPAGIS** de **ERASMUS+** vise à moderniser les programmes d'enseignement de l'agriculture de précision à l'aide de nouvelles technologies, telles que les Système d'Information Géographique / SIG, les Big Data et la télédétection.

Cette modernisationsera réalisée en analysant et en actualisant les programmes existants en fonction des besoins éducatifs et en développant de nouveaux programmes certifiés en fonction



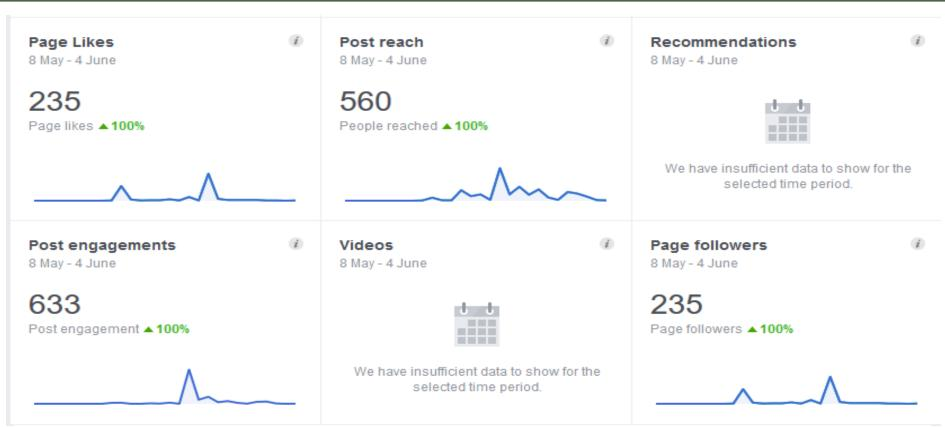






Reach: Organic/Paid Post clicks Reactions, comments & shares								
Published	Post	Type	Targeting	Reach (Đ	Engag	ement	Promote
24/05/2019 10:37	Cupagis.ensa.dz added a button to help you learn more about them.	S	0	78		9 7		Boost Post
24/05/2019 10:22	Réunion CUPAGIS.ENSA du 22 mai 2019		•	422		348 198		Boost Post
22/05/2019 12:55		=	0	83		9		Boost Post
17/05/2019 08:00	Le projet CUPAGIS de ERASMUS+ vise à moderniser les programmes	-	0	196		1 12		Boost Post
17/05/2019 06:46	Cupagis.ensa.dz updated their business hours.	S	②	58		3 7		Boost Post





Link to the project webpage



http://www.ensa.dz/projet-erasmuscupagis/

https://www.facebook.com/EnsaAlger/

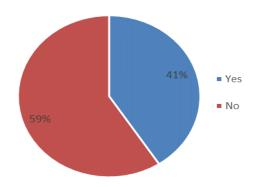
https://www.facebook.com/ENSA.CUPAGIS.Team/



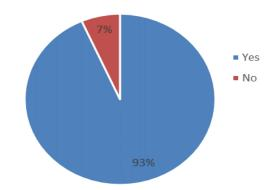
Questionnaire for students

For more information about the questionnaire analysis, see the corresponding file.

5- Do you know the CUPAGIS project :



18-The project CUPAGIS is based on years of European experience. In this regard, do you consider it right to use it in the modernization of the teaching process?

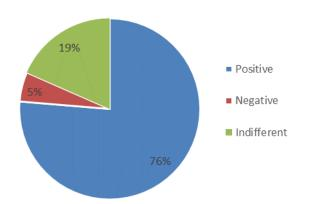




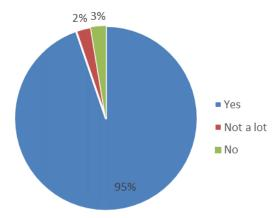
Questionnaire for students

For more information about the questionnaire analysis, see the corresponding file.

17- What do you think about the participation of your University in international projects along with the leading European universities?



23- Are you interested to get more information about the purpose, objectives and the scope of the CUPAGIS project?





Quality Assurance Plan

An internal quality assurance (draft) plan has been drafted detailing the control mechanisms and procedures. The purpose is to monitor and evaluate the implementation of the planned activities of the Project.



Name, Surname	Occupation	Organization	Contact info (email)	
Mr. DELLI Réda	Teacher (Manager WP4)	ENSA, Algiers	r.delli@ensa.dz	
Mr. BOUDHAR Lyes	Teacher	ENSA, Algiers	I.boudhar@ensa.dz	



PASENSO

The ceation of PASENSO office is under study and in progress.







Communication

- Communication with Algerian Universities is made mainly from emails and personal meetings. To date, two meetings have been organized (Oran and Mostaganem, June 2019).
- > Communication with EU partners is made mainly from emails.
- Communication with the Coordinator (P1) is made mainly from emails. In addition to this type of communication a first face-to-face meeting was also organized at TTU (kickoff meeting of the CUPAGIS-ERASMUS Project, February 2019).





Additional information

More details about the PASENSO objectives are required.

➤ More information about the list of equipment that will be received as part of the CUPAGIS Project.



Feedback on the QA plan submitted for review.









Thank you for you attention!

Dr. Laribi Abdelkader
Head of Soil Science Department

(email: abdelkader.laribi@edu.ensa.dz)

Mobile phone: 00213697892386

